## Callaway County, MO



#### **Sidewalk Assessment 2013**









#### **Table of Contents**

Criteria	p. 1
Community Sidewalk Maps	p. 2
Sidewalk Surveys	p. 20

#### Criteria

The incorporated communities of Auxvasse, Fulton, Holts Summit, Kingdom City, Mokane, and New Bloomfield are included in the 2013 assessment. The community of Lake Mykee has no sidewalks and was not mapped.

The sidewalks in Auxvasse, Holts Summit, Kingdom City, Mokane, and New Bloomfield were assessed on their current conditions in April and May of 2012 by staff at the Mid-Missouri Regional Planning Commission. The community of Fulton was inventoried in April of 2013 by student interns from the Geography Department at the University of Missouri-Columbia. The data collected by the student interns was reviewed by Mid-MO RPC staff. The chart below depicts the overall condition of sidewalks in the county:

	Condition in Linear Feet						
	Good Fair Poor						
Auxvasse	5,696	822	7,389	13,907			
Fulton	172,990	46,032	12,936	231,958			
<b>Holts Summit</b>	34,407	0	0	34,407			
Kingdom City	1,455	0	1,218	2,673			
Lake Mykee	-	-	-	-			
Mokane	329	1,801	6,827	8,957			
New Bloomfield	0	0 1,541		1,541			
	Total Good:	Total Fair:	Total Poor:				
	214,877	48,655	29,911	293,443			

The following criteria were used in assessing conditions. These assessment criteria are being used for assessments by all Regional Planning agencies across Missouri.

**Good:** Unlikely to hinder mobility of the average pedestrian. The sidewalk is free from significant cracking, buckling, gravel surfaces, or other debris which would impede pedestrian traffic.

Map key: Green

**Fair:** Uneven and distressed surface that hinders mobility of the average pedestrian. The sidewalk contains surface cracks, vegetation overgrowth, or debris.

Map key: Yellow

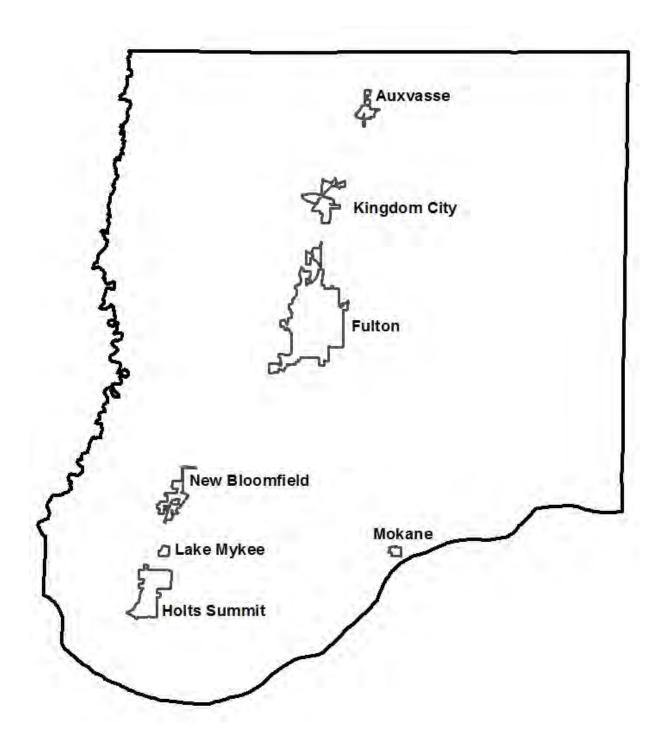
**Poor:** Impassable to mobility impaired pedestrian; hinders mobility of average pedestrian. The sidewalk has deep cracking or buckling, significant vegetative overgrowth, poor drainage, bulging surface (due to tree roots) and / or debris such that pedestrian travel would be impeded.

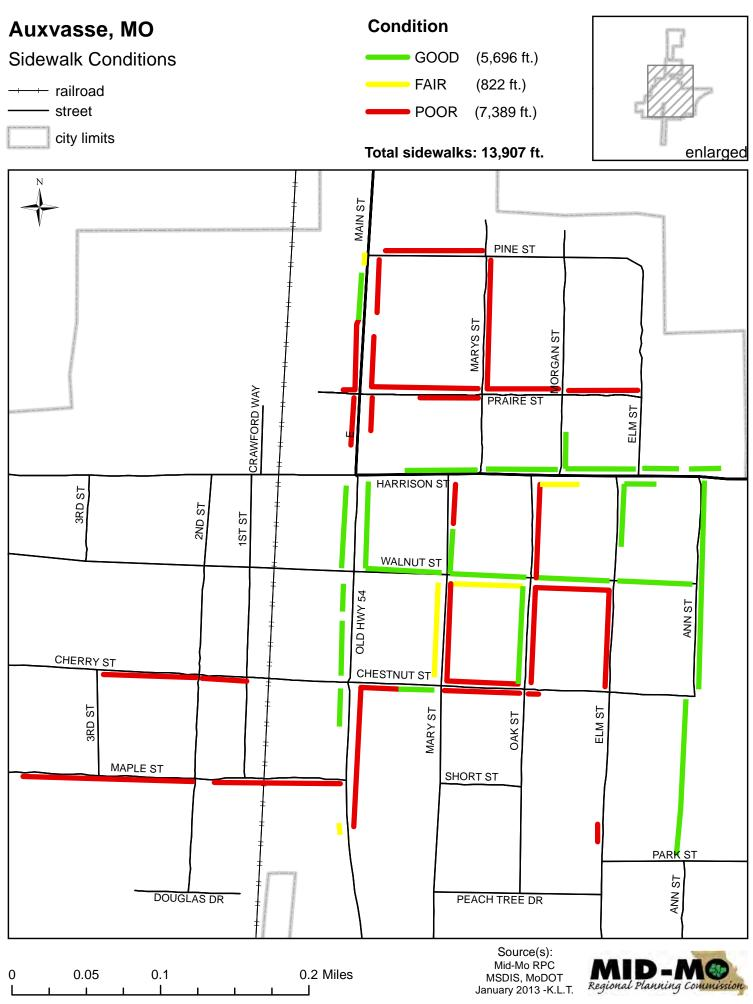
Map key: Red

**Gap:** No sidewalk is present. Not mapped.

#### **Community Sidewalk Maps**

The following maps were created to illustrate location and condition of sidewalks within the communities of Auxvasse, Fulton, Holts Summit, Kingdom City, Mokane, and New Bloomfield.





## Fulton, MO (Overview)

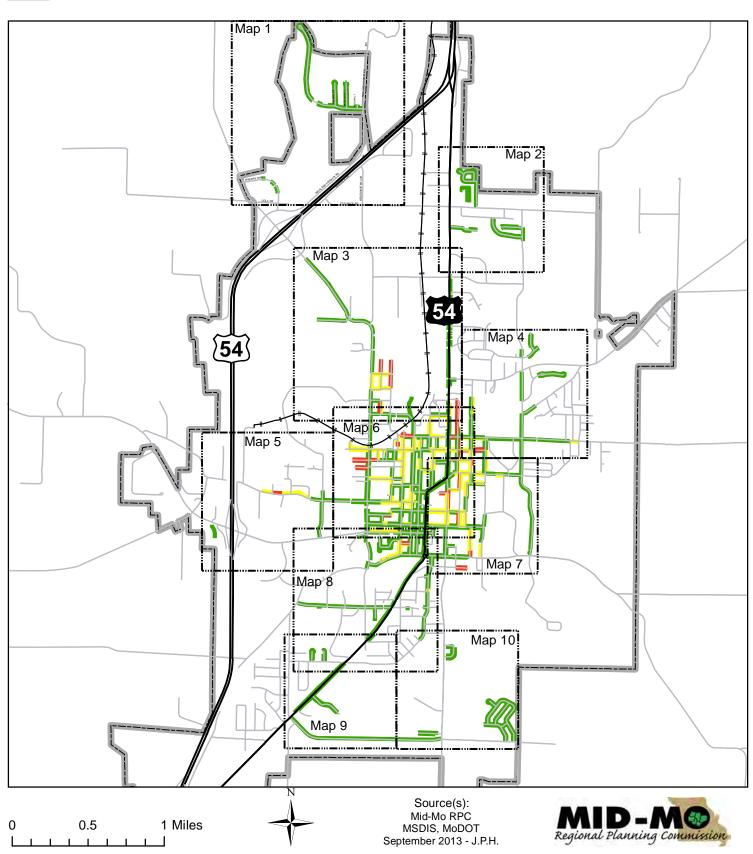
#### 

#### **Condition (City wide)**

Good (172,990 ft.)

Fair (46,032 ft.)

Poor (12,936 ft.)



## Fulton, MO (Map 1 of 10)

#### Sidewalk Conditions

----- Railroad

— Street

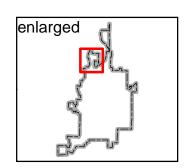
City Limits

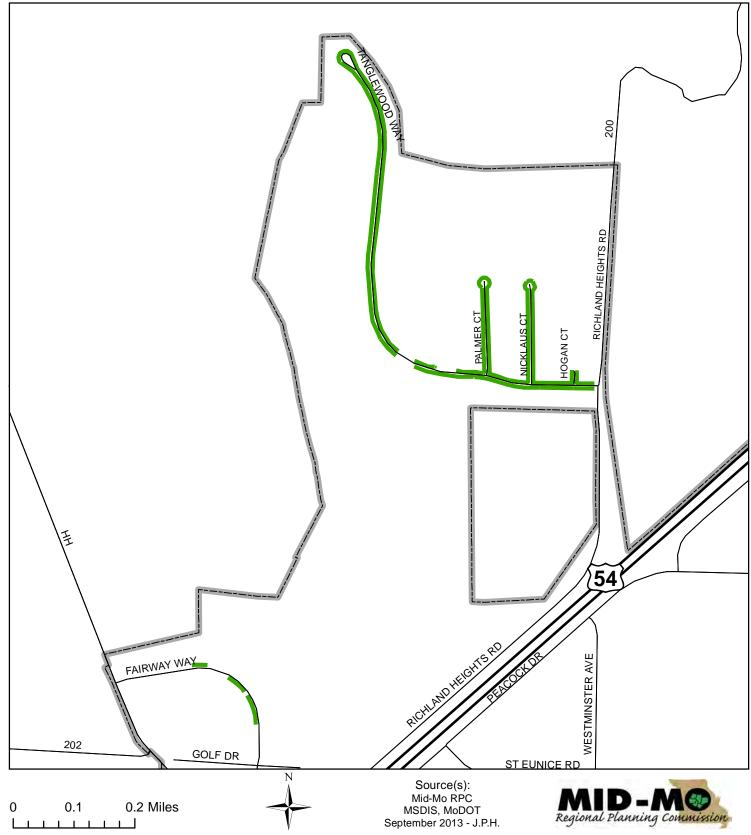
#### **Condition (City wide)**

Good (172,990 ft.)

Fair (46,032 ft.)

Poor (12,936 ft.)





## Fulton, MO (Map 2 of 10)

#### Sidewalk Conditions

0.1

0.2 Miles

----- Railroad

— Street

City Limits

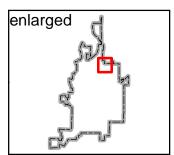
#### **Condition (City wide)**

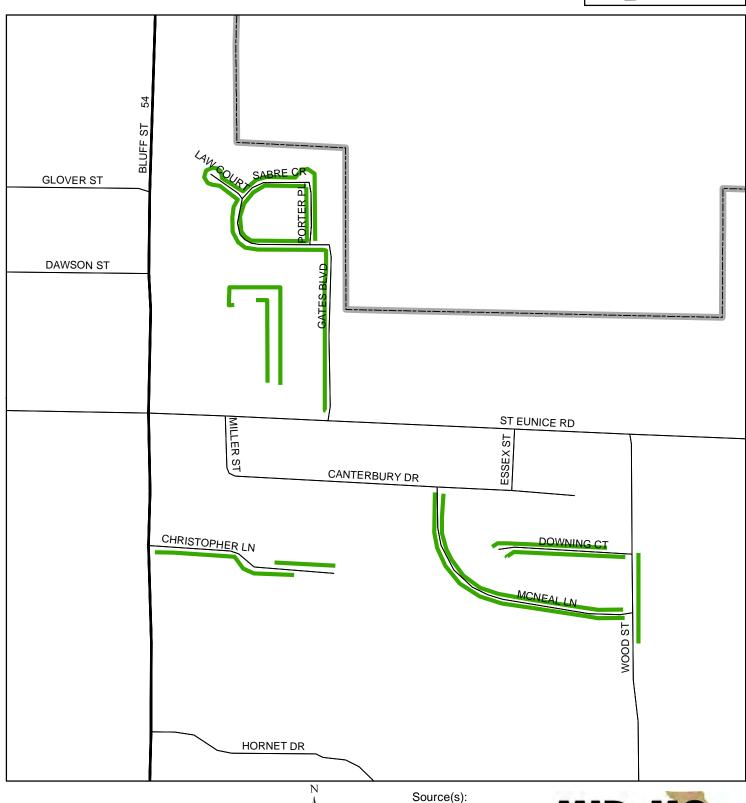
Good (172,990 ft.)

Fair (46,032 ft.)

Poor (12,936 ft.)

Total sidewalks: 231,958 ft.





Mid-Mo RPC

MSDIS, MoDOT

September 2013 - J.P.H.

## Fulton, MO (Map 3 of 10)

#### Sidewalk Conditions

----- Railroad

Street

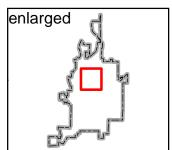
\_\_\_\_ City Limits

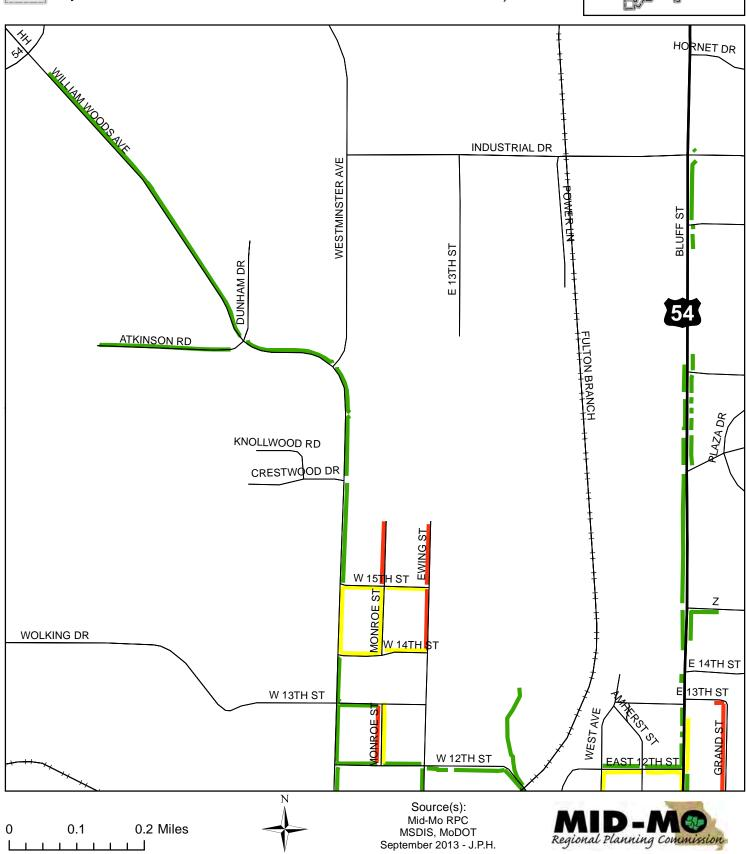
#### **Condition (City wide)**

Good (172,990 ft.)

Fair (46,032 ft.)

Poor (12,936 ft.)





### Fulton, MO (Map 4 of 10)

#### Sidewalk Conditions

------ Railroad

Street

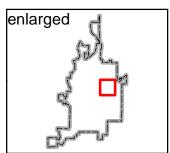
City Limits

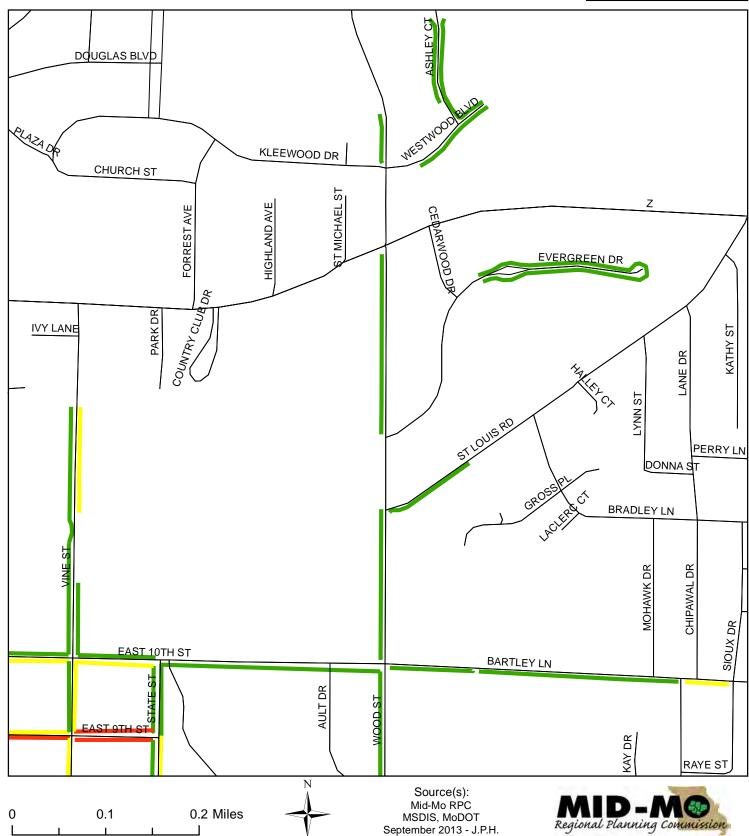
#### **Condition (City wide)**

Good (172,990 ft.)

Fair (46,032 ft.)

Poor (12,936 ft.)





## Fulton, MO (Map 5 of 10)

#### Sidewalk Conditions

----- Railroad

— Street

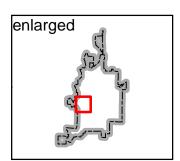
City Limits

#### **Condition (City wide)**

Good (172,990 ft.)

Fair (46,032 ft.)

Poor (12,936 ft.)





#### Fulton, MO (Map 6 of 10) **Condition (City wide)** enlarged Good (172,990 ft.) Sidewalk Conditions Fair (46,032 ft.) --- Railroad Poor (12,936 ft.) Street City Limits Total sidewalks: 231,958 ft. W 12TH ST EWING ST AMHERS<mark>T</mark> WEST AVE W 11TH ST 11TH PL T 10TH ST EAST 10TH ST PENN AVE BROWN AVE E AVE WEST 9TH ST EAST 9TH ST GREEN ST PINE ST CENTER ST COURT ST N E 8TH ST CARVER DR N E 8TH ST NORTH WEST ST NW ST E 8TH ST E8THST W 8TH ST CARVER DR WOODLAWN AV W 8TH ST 8TH AVE ILLCREST S ST LOWIS AVE JEFFERSON E 7TH ST SUNSET DR GRAND AVE W 7TH ST EAST 7TH W 6TH ST E 6TH ST MARKET NE ST OAK ST SYCAMORE S

Source(s): Mid-Mo RPC

MSDIS, MoDOT

September 2013 - J.P.H.

0.1

0.2 Miles


## Fulton, MO (Map 7 of 10) **Condition (City wide)** enlarged Good (172,990 ft.) Sidewalk Conditions Fair (46,032 ft.) — Railroad Poor (12,936 ft.) Street City Limits Total sidewalks: 231,958 ft. STEPHENS OF N E 8TH ST N E 8TH ST HIGH ST MIDDLE ST E 8TH ST EAST 7TH ST HILLCREST ST E 7TH ST GRAND AVE E 6TH ST E SIXTH ST W 5TH ST 4TH ST OAK ST RAVINE ST DDISON ST O 2ND ST SMITH ST OAKAVE E FIRST ST Source(s): Mid-Mo RPC 0.1 0.2 Miles MSDIS, MoDOT

September 2013 - J.P.H.

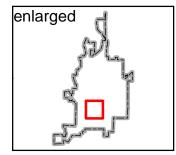
# 

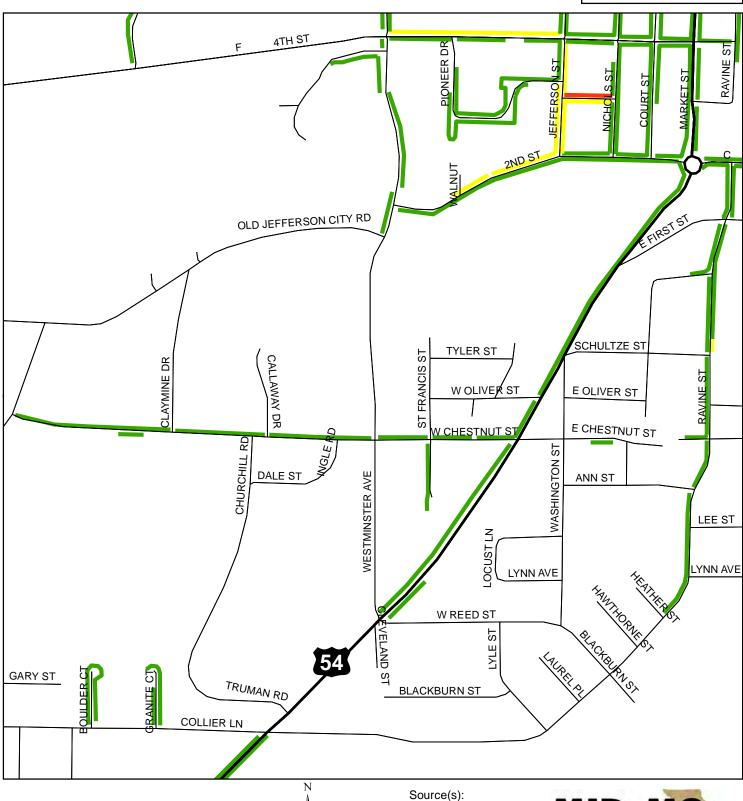
0.2 Miles

0.1



Total sidewalks: 231,958 ft.





Mid-Mo RPC

MSDIS, MoDOT

September 2013 - J.P.H.

### Fulton, MO (Map 9 of 10)

#### Sidewalk Conditions

----- Railroad

— Street

City Limits

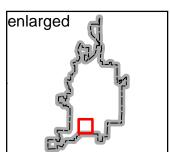
#### **Condition (City wide)**

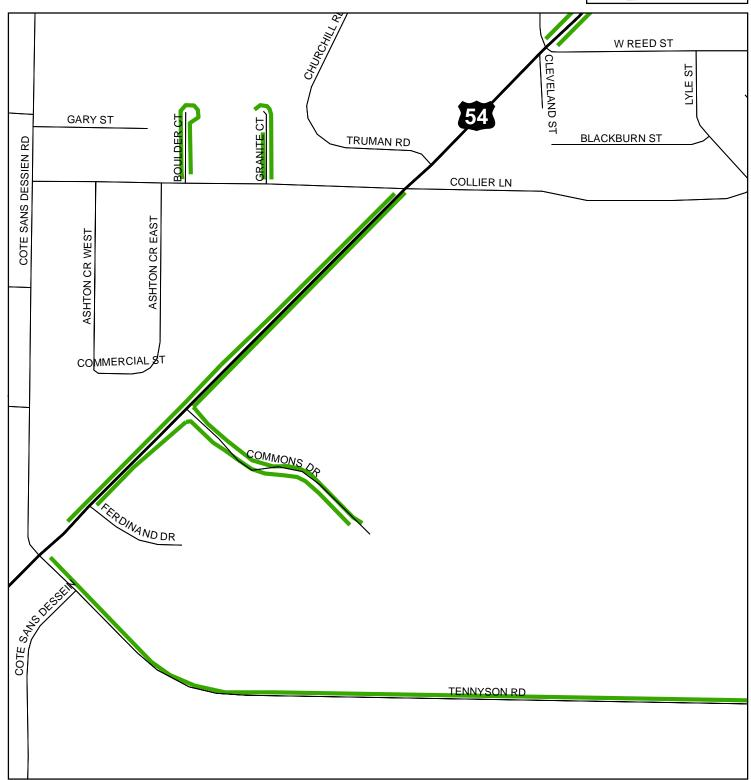
Good (172,990 ft.)

Fair (46,032 ft.)

Poor (12,936 ft.)

Total sidewalks: 231,958 ft.







Source(s): Mid-Mo RPC MSDIS, MoDOT September 2013 - J.P.H.



## Fulton, MO (Map 10 of 10)

#### Sidewalk Conditions

----- Railroad

— Street

City Limits

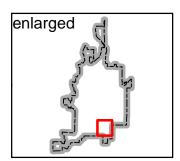
#### **Condition (City wide)**

Good (172,990 ft.)

Fair (46,032 ft.)

Poor (12,936 ft.)

Total sidewalks: 231,958 ft.





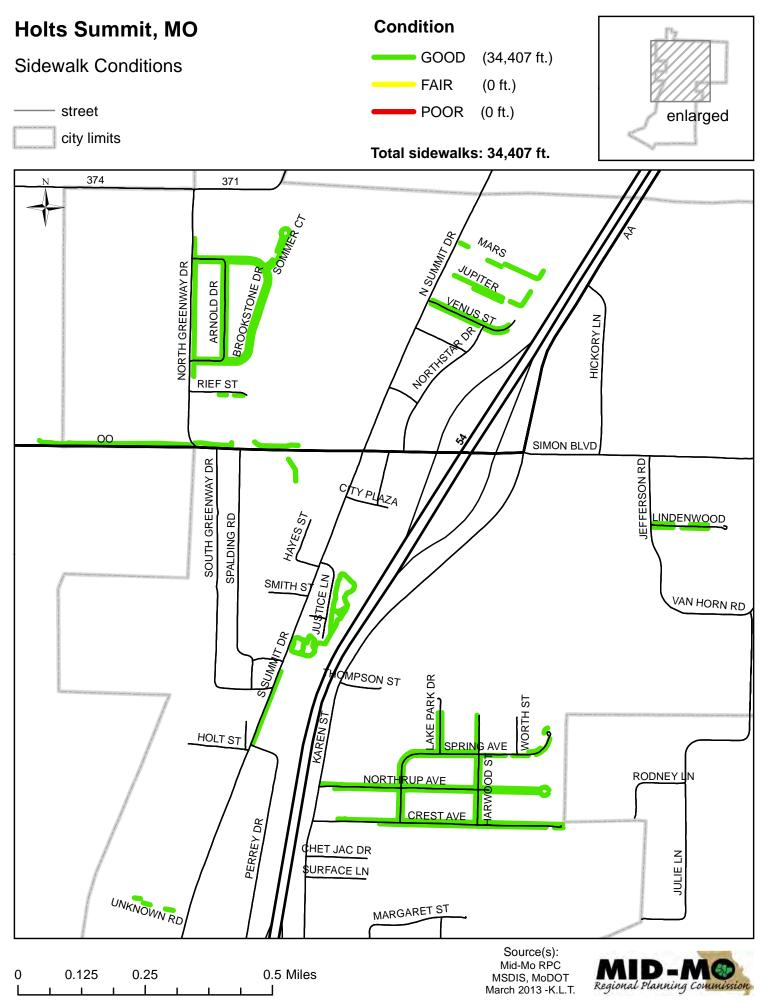
Mid-Mo RPC

MSDIS, MoDOT

September 2013 - J.P.H.

0.2 Miles

0.1



## **Kingdom City, MO**

Sidewalk Conditions

----- railroad
------ street

city limits

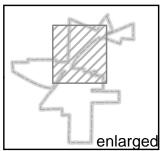
#### Condition

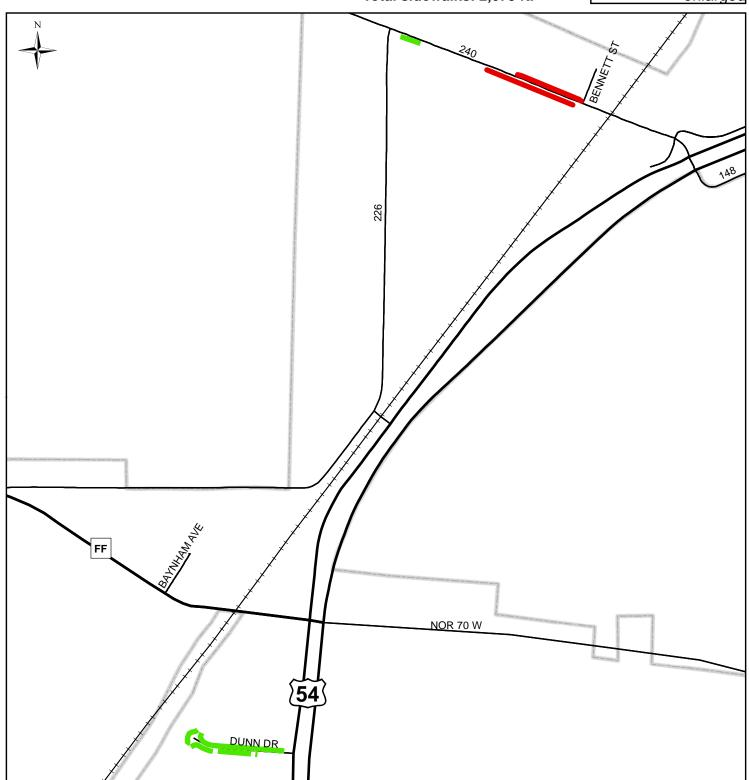
GOOD (1,455 ft.)

FAIR (0 ft.)

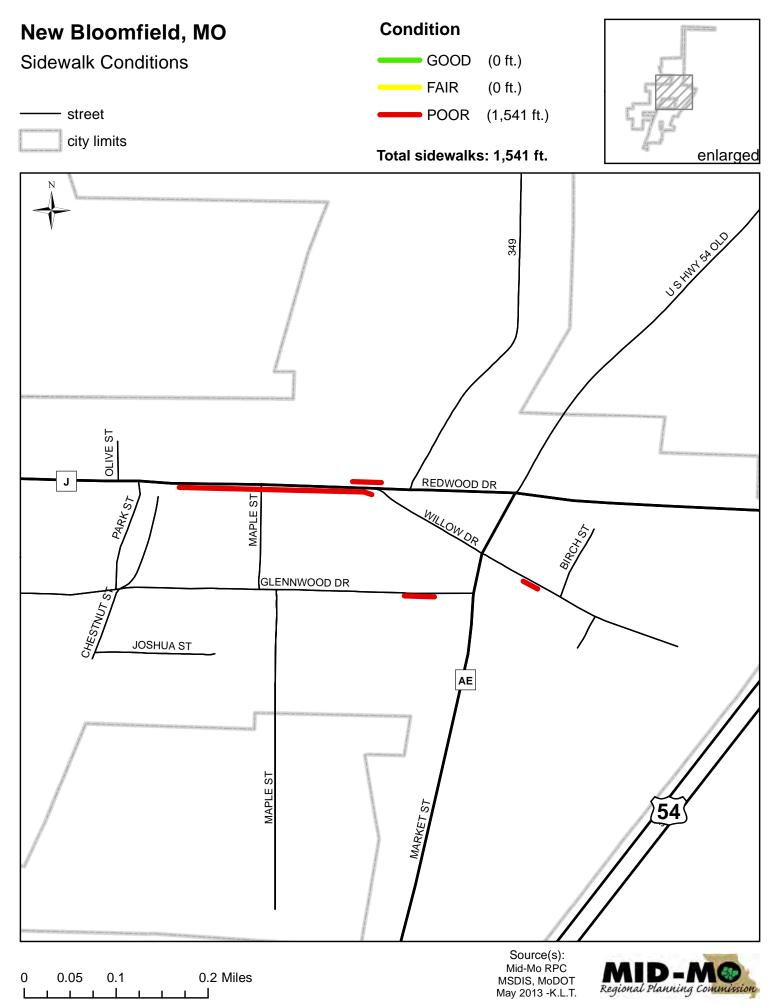
POOR (1,218 ft.)

Total sidewalks: 2,673 ft.





# **Condition** Mokane, MO GOOD Sidewalk Conditions (329 ft.) **FAIR** (1,801 ft.) **POOR** (6,827 ft.) street city limits Total sidewalks: 8,957 ft. enlarged COLLIER ST COLLIER LN MCALL ST Q BROAD ST Source(s): Mid-Mo RPC MSDIS, MoDOT May 2013 -K.L.T. 0.2 Miles 0.05 0.1 Regional Planning Commission



#### **Sidewalk Surveys**

All communities in the Mid-Missouri Regional Planning Commission Region were sent a survey to understand current conditions and future needs concerning sidewalks. Copies of those surveys that were returned are included in this section. In compiling information received from surveys and by individual inspection of sidewalks in each community the following general overview of condition was created.

	Survey feedback	General Inspection
Auxvasse	No comprehensive sidewalk plan, sidewalks are viewed as moderate importance. The city has sidewalk ordinances that address construction and maintenance. ADA compliance is a high priority for the city.	Most sidewalks are navigable, even those in "poor" condition. There are some areas where there is lack of connectivity between sections, but connectivity between the school and city center is good.
Fulton	No comprehensive sidewalk plan, sidewalks are viewed as moderate importance. The city has sidewalk ordinances that address construction and maintenance. Connectivity and ADA compliance are high priorities for the city.	Most of the city center is well connected with access to downtown businesses, public offices, schools, and the library. Other parts of the city contain older portions of sidewalk that are in need of updating and better connectivity.
Holts Summit	The city does have a comprehensive sidewalk plan, sidewalks are viewed as high importance. The city has sidewalk ordinances that address construction and maintenance. Sidewalks provide adequate access to the public school and recreational areas.	All sidewalks are newly constructed and most are ADA compliant. There is a lack of connectivity, but the city is developing a strategy to remedy this issue.
Kingdom City	No survey returned. Sidewalks do not provide adequate access to the public school.	There is very little total sidewalk in the city. Small segments are old and almost indiscernible.
Mokane	No comprehensive sidewalk plan, sidewalks are viewed as low importance. The city does not have sidewalk ordinances. There is no public school within the city limits, but there is one within 2 miles.	Most sidewalks are in "poor" condition. Some areas have significant buckling due to mature trees and vegetation. Many are crumbling and/or indiscernible.
New Bloomfield	No survey returned. Sidewalks do not provide adequate access to the public school and are not ADA compliant.	Most sidewalks are in "poor" condition. While many sidewalks have ramps, they are very steep and cross gravel to connect to the next section.

## Sidewalk Assessment Questionnaire:

Cit	A	Man A. L. O. P. Allymero
Cit	γ/ v	Illage Name:
Na	me	Village Name: Lity OF AUXVOSSQ e/Title of person filling out survey: Missy Hocks, City Clerk
		1 100 g 1 1 1 1 1 1 1 1 1 1 1 1 1 1 1 1
	1.	To,
		**If sidewalks do not exist in your jurisdiction, please skip questions 2-7.
	2.	If sidewalks exist, does your jurisdiction have sidewalk codes or regulations? Yes No
	2	
	3.	If sidewalk codes and/or regulations exist, which of the following do they address?
		Maintenance Snow Removal
		Construction as part of new development (All of the ob-
		Construction as part of new development All of the above
	4	Please rate the <u>overall condition</u> of your sidewalks.
		Excellent Good Poor Fair N/A
		Tall N/A
	5.	Please rate the adequacy of your sidewalks. (Is the number of existing sidewalks sufficient for
		current usage?)
		Excellent Good Sufficient Fair Poor
	6.	Please rate the width of existing sidewalks.
		Excellent Good Sufficient Fair Poor
7	7.	Do the majority of your existing sidewalks have curbs or ramps where they join the street?
		Curbs Equal number
	8.	On a scale of 1 to 10, how important are sidewalks to your citizens?
		Unimportant Very Important
		1 2 3 4 5 6 7 8 9 10
9	9.	Does your jurisdiction have a school within its city limits (Yes) No

motive? Hea	n is being considered, what ith/wellness ucing environmental imp  Katrina Thomas  Mid-Missouri Region  PO Box 140	Beautification act Other	;
motive? Hea	lth/wellness	Beautification	Accessibility
motive?			
	n is being considered, wh	nich of the following r	easons best describes the city/villa
	n is being considered, whimprovements?	at areas of your jurise	diction are being targeted for side
No,	but we are considering it	.)	.5
Yes,	the plan is currently in d	evelopment.	17
Yes,	the plan has been compl	eted.	
11. If expansion	n is being considered, has	your jurisdiction crea	ted a comprehensive sidewalk pla
	nis time In the f	uture) We wi	ll not seek to expand.

# Sidewalk Assessment Questionnaire:

Cit	y/\	/illage Name: FC	SLTO	N	m	υ,						
Va	me	e/Title of person filli	ng out su	ırvey:	Les	Hua	SON	P	LANU	1, Ng	_	1+0
	1.	Does your jurisdic **If sidewalks do				•			Yes stions 2		No	
	2.	If sidewalks exist,	does yo	ur juri	sdiction	n have sid	dewalk (	codes c	or regula	itions?	Yes	No
	3.	If sidewalk codes a	and/or re	egulat	ions exi	ist, which	of the	followi	ng do th	iey addi	ress?	
		Maintenan	ce				<b>Enov</b>	w Remo	oval			
		Construction	on as par	t of n	ew dev	elopmen	t All o	f the a	bove			
	4.	Please rate the <u>ov</u>	erall con	dition	of you	r sidewal	KS.					
		Excellent	Good		Po	or	Fair		N/A			
	5.	Please rate the adcurrent usage?)	equacy o	of you	r sidew	alks. (Is	the num	ber of	existing	; sidewa	alks suffici	ent fo
		Excellent	Good	ł	Suf	fficient	Fair	$\supset$	Poor	r		
	6.	Please rate the wi	dth of ex	isting	sidewa	ılks.						
		Excellent	Good		Suf	ficient	Fair		Poor			
	7.	Do the <u>majority</u> of	your exis	sting s	idewal	ks have c	urbs or	ramps	where t	hey joir	n the stree	et?
		Curbs	Ramp			ual numb	1					
	8.	On a scale of 1 to 1		mport	ant are	sidewall	ks to you	ur citize	ens?	Von	<sup>,</sup> Importan	
		1	2	3	4	(5)	6	7	8	9	10	t
	9.	Does your jurisdict	ion have	2 coh	المارين الم	olo lta alt	د المداد ٦	(Vi-	$\supset$	A		
	٠.	Does your jurisdict	on nave	a SCIII	ooi with	iiii its city	/ IIIIIIts?	Yes		No		

	10. Is your juriso	diction act	ively seeking to exp	and existin	g sidewal	ks:		
	At th	is time	In the future	) 1	We will no	ot seek to exp	and.	
	11. If expansion	is being c	onsidered, has your	jurisdictio	n created	a compreher	nsive sidewa	lk plan?
	Yes,	the plan h	as been completed					
	Yes,	the plan is	currently in develo	pment.				191
	N6, 1	out we are	considering it				5	
	12. If expansion expansion/i		onsidered, what arents?	eas of your	jurisdicti	on are being	targeted for	sidewalk
	13. If expansion motive?	n is being o	onsidered, which o	f the follow	ving reaso	ons best desc	ribes the city	//village'
	Heal	th/wellnes	ss	Beautifi	cation	Accessik	oility	
	Redu	ıcing envir	onmental impact	(	Other: _			_
Pl	ease return to:	Mid-Mi	Thomas ssouri Regional Pla	nning Com	mission			
		PO Box Ashlan	d, MO 65010		-			
		Phone:	573-657-9779					
		Fax:	573-657-2829					
		Email:	katrinathomas@n	mrpc.org				

## Sidewalk Assessment Questionnaire:

City/V	llage Name: Holts Shmmit	
Name	Title of person filling out survey: Katnin Williams (RPC staff)	
1.	Does your jurisdiction currently have existing sidewalks?  Yes  No  **If sidewalks do not exist in your jurisdiction, please skip questions 2-7.	
2.	If sidewalks exist, does your jurisdiction have sidewalk codes or regulations? Yes No	
3.	If sidewalk codes and/or regulations exist, which of the following do they address?	
	Maintenance Snow Removal	
	Construction as part of new development All of the above	
4.	Please rate the <u>overall condition</u> of your sidewalks.  Excellent Good Poor Fair N/A	
5.	Please rate the <u>adequacy</u> of your sidewalks. (Is the number of existing sidewalks sufficient for current usage?)	r
	Excellent Good Sufficient Fair Poor	
6.	Please rate the width of existing sidewalks.  Excellent Good Sufficient Fair Poor	
7.	Do the <u>majority</u> of your existing sidewalks have curbs or ramps where they join the street?  Curbs Ramps Equal number	
8.	On a scale of 1 to 10, how important are sidewalks to your citizens?	
	Unimportant  1 2 3 4 5 6 7 8 9 10	
9.	Does your jurisdiction have a school within its city limits? Yes No	

10. Is your juris	sdiction actively	seeking to expan	d existing sidewalk	s:	
At t	his time	In the future	We will not	seek to expand.	
11. If expansion	n is being consi	dered, has your ju	risdiction created a	comprehensive sidewalk plan?	)
Yes,	, the plan has b	een completed.			
Yes,	, the plan is curi	rently in developn	nent.		
No,	but we are con	sidering it.			
expansion/	improvements? Proposed Summi	sidewalk + Dr. of	_ expansion Karen Dr	n are being targeted for sidewa	
Hea	lth/wellness		Beautification (	Accessibility	
Red	ucing environm	ental impact	Other:		

Jan 23 12 11:47a

## Sidewalk Assessment Questionnaire:

City/Vi	illage Name: City if Mallane
	Title of person filling out survey: Six Leffer City Clerk
1.	Does your jurisdiction currently have existing sidewalks?  **If sidewalks do not exist in your jurisdiction, please skip questions 2-7.
2.	If sidewalks exist, does your jurisdiction have sidewalk codes or regulations? Yes No
3.	If sidewalk codes and/or regulations exist, which of the following do they address?
	Maintenance Snow Removal
	Construction as part of new development All of the above
4.	Please rate the <u>overall condition</u> of your <u>side</u> walks.
	Excellent Good Poor Fair N/A
5.	Please rate the <u>adequacy</u> of your sidewalks. (Is the number of existing sidewalks sufficient for
	current usage?)
	Excellent Good Sufficient Fair Poor
6.	Please rate the width of existing sidewalks.
	Excellent Good Sufficient Fair Poor
7.	Do the majority of your existing sidewalks have curbs or ramps where they join the street?
	Curbs Ramps Equal number N/H
8.	On a scale of 1 to 10, how important are sidewalks to your citizens?
	Unimportant Very Important
	1 2 3 4 5 6 7 8 9 10
9.	Does your jurisdiction have a school within its city limits?, Yes No

<ol><li>Is your jurisdiction active</li></ol>	y seeking to expand	existing sidewalks:
---	---------------------	---------------------

At this time

In the future

We will not seek to expand

11. If expansion is being considered, has your jurisdiction created a comprehensive sidewalk plan?

Yes, the plan has been completed.

Yes, the plan is currently in development.

No, but we are considering it.

12. If expansion is being considered, what areas of your jurisdiction are being targeted for sidewalk expansion/improvements?

13. If expansion is being considered, which of the following reasons best describes the city/village's motive?

Health/wellness

Beautification

Accessibility

Reducing environmental impact

Other.

Please return to:

**Katrina Thomas** 

Mid-Missouri Regional Planning Commission

PO Box 140

Ashland, MO 65010

Phone: 573-657-9779 Fax: 573-657-2829

Email: katrinathomas@mmrpc.org